Page 1 of 6

CX Posting No.: DOE-ID-INL-22-022

SECTION A. Project Title: USG #121 Test

### **SECTION B. Project Description and Purpose:**

The Idaho National Laboratory (INL) Wireless Test Bed (WTB) USG 121 Customer has requested the use of the INL test range, and off-site areas surrounding the INL desert site to perform radio frequency (RF) testing and research over a vast range of technologies. This research and testing will examine the various operational characteristics of fixed and mobile transceivers including the use of RF collection sensors and data recording devices.

Existing INL facilities and infrastructure, roads and disturbed grounds will serve as the primary work location for those involved in the USG 121 effort. INL T-roads furnish access to some test locations and the appropriate steps will be taken to coordinate with the INL Fire Marshal and Security as required. There may be a couple vehicles that will park at the edge of a T-road without vegetation. The effort is not anticipated to disturb the soil or associated foliage. Existing ground rods will be used when needed. Remote and portable WTB work locations will require temporarily placed restrooms; potable or wastewater utilities are not required.

Customer equipment is in the form of Vehicle mount, rack mount, manpack or handheld transceivers/radios/servers. The associated antennas range from small omni multiband antennas to half size cellular directional antennas. GPS antennas will be used to provide timing and are smaller than a baseball. External communication will be facilitated through VSAT or commercial satellite services. Customer provided satellite dishes may range between 0.33 to 2 meters. Associated VSAT/Satellite equipment will be rack mountable and no larger than three rack space units. Military style vehicles/ATV's will be used for RF equipment. Helicopters and UAV/UAS's will also carry RF equipment. The helicopter use for UAV runway and will fly above the 1500 foot restriction other than when landing. The helicopters and UAV/UAS's will takeoff and land at the designated INL landing/takeoff areas northeast of INTEC (UAV landing strip).

INL WTB staff will assist with customer equipment and utilize existing power and HVAC within INL approved workspace. Antennas will be placed outside of the buildings and the required coax cable will be ran through existing pass-through ports. At trailer locations, including locations where the customers use their vehicle as a workspace, the customer will integrate equipment into the trailer/vehicle and use trailer/vehicle HVAC and power. Antennas will be deployed outside of the trailer/vehicles and coax will be ran though pass-through ports or windows.

INL WTB work trailers require external AC and/or generator connections facilitated by INL electrician and/or site services. Deep cell batteries and/or portable generators may be used with vehicle workspace configurations. All batteries will be strapped down within the vehicle and hitch mount racks will hold/secure portable generators and fuel cans. If required and as directed by the fire marshal, a fire break up to 30-ft in radius may be mowed around field generators; no sagebrush will be mowed. No customer generated/provided excess material or waste will be left at INL. For all areas located outside the INL boundary, project personnel will coordinate with BLM to obtain all the necessary special use permits for this type of operation.

The duration of testing is expected to be approximately 2 weeks.

Please refer to Table 1 and Maps 1,2, and 3 below for detailed location information.

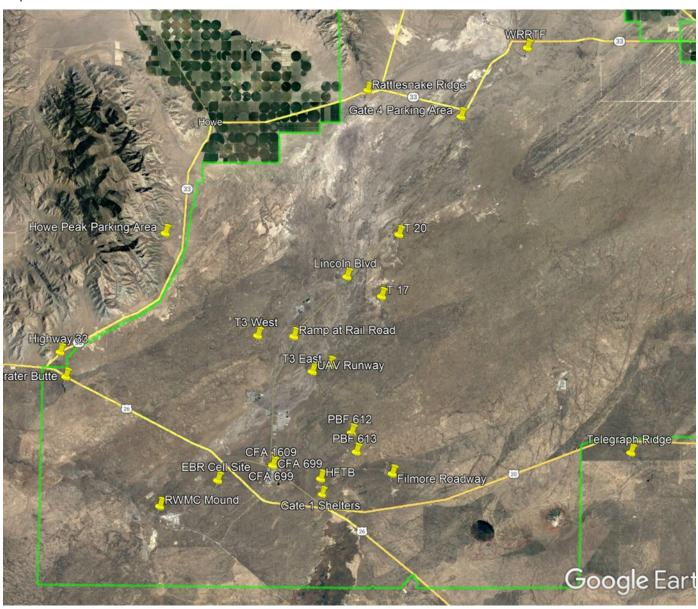
Page 2 of 6

Table 1

Description         Latitude         Longitude           CFA 699         43°31'55.36"N         112°56'42.14"W           CFA 1609         43°31'52.68"N         112°56'41.89"W           PBF -613         43°32'27.45"N         112°51'43.91"W           PBF -612         43°33'17.30"N         112°52'1.06"W           Crater Butte         43°35'41.66"N         113°8'58.28"W           UAV Runway         43°35'55.19"N         112°54'20.74"W           Howe Peak Parking Area         43°41'52.15"N         112°51'1.99"W           HFTB         43°31'17.73"N         112°51'1.99"W           WRRTF         43°49'51.62"N         112°41'28.70"W           T3 East         43°36'12.17"N         112°53'18.18"W           T3 West         43°37'28.09"N         112°57'35.50"W           T17         43°39'9.51"N         112°50'13.17"W           T20         43°41'49.42"N         112°49'10.61"W           Gate 1 Shelters         43°30'39.81"N         112°53'45.57"W           Filmore Roadway         43°31'31.18"N         112°49'36.10"W           Highway 33         43°36'45.40"N         113°9'19.18"W           Telegraph Ridge         43°37'26.11"N         112°55'26.47"W           Lincoln Blvd         43°37'26.11"N         112°55'1		1	
CFA 1609         43°31'52.68"N         112°56'41.89"W           PBF -613         43°32'27.45"N         112°51'43.91"W           PBF -612         43°33'17.30"N         112°52'1.06"W           Crater Butte         43°35'41.66"N         113°8'58.28"W           UAV Runway         43°35'55.19"N         112°54'20.74"W           Howe Peak Parking Area         43°41'52.15"N         113°3'5.20"W           Rattlesnake Ridge         43°48'4.28"N         112°51'1.99"W           HFTB         43°31'17.73"N         112°51'1.99"W           WRRTF         43°49'51.62"N         112°41'28.70"W           T3 East         43°36'12.17"N         112°53'18.18"W           T3 West         43°37'28.09"N         112°57'35.50"W           T17         43°39'9.51"N         112°50'13.17"W           T20         43°41'49.42"N         112°49'10.61"W           Gate 1 Shelters         43°30'39.81"N         112°53'45.57"W           Filmore Roadway         43°31'31.18"N         112°49'36.10"W           Highway 33         43°36'45.40"N         113°9'19.18"W           Telegraph Ridge         43°31'31.18"N         112°49'36.10"W           Ramp at Railroad         43°37'26.11"N         112°55'16.89"W           & Mile         44°3'57.67"N	Description	Latitude	Longitude
PBF -613         43°32'27.45"N         112°51'43.91"W           PBF -612         43°33'17.30"N         112°52'1.06"W           Crater Butte         43°35'41.66"N         113°8'58.28"W           UAV Runway         43°35'55.19"N         112°54'20.74"W           Howe Peak Parking Area         43°41'52.15"N         112°54'20.74"W           Rattlesnake Ridge         43°48'4.28"N         112°51'1.99"W           HFTB         43°31'17.73"N         112°53'50.98"W           WRRTF         43°49'51.62"N         112°41'28.70"W           T3 East         43°36'12.17"N         112°53'18.18"W           T3 West         43°37'28.09"N         112°57'35.50"W           T17         43°39'9.51"N         112°50'13.17"W           T20         43°41'49.42"N         112°49'10.61"W           Gate 1 Shelters         43°30'39.81"N         112°49'10.61"W           Filmore Roadway         43°31'31.18"N         112°49'36.10"W           Highway 33         43°36'45.40"N         113° 9'19.18"W           Telegraph Ridge         43°32'24.17"N         112°55'26.47"W           Lincoln Blvd         43°37'26.11"N         112°55'16.89"W           8 Mile         44°3'57.67"N         112°55'16.89"W           4 Corners         43°59'15.03"N	CFA 699	43°31'55.36"N	112°56'42.14"W
PBF-612         43°33'17.30"N         112°52'1.06"W           Crater Butte         43°35'41.66"N         113° 8'58.28"W           UAV Runway         43°35'55.19"N         112°54'20.74"W           Howe Peak Parking Area         43°41'52.15"N         113° 3'5.20"W           Rattlesnake Ridge         43°48'4.28"N         112°51'1.99"W           HFTB         43°31'17.73"N         112°53'50.98"W           WRRTF         43°49'51.62"N         112°41'28.70"W           T3 East         43°36'12.17"N         112°53'18.18"W           T3 West         43°37'28.09"N         112°57'35.50"W           T17         43°39'9.51"N         112°50'13.17"W           T20         43°41'49.42"N         112°49'10.61"W           Gate 1 Shelters         43°30'39.81"N         112°49'36.10"W           Filmore Roadway         43°31'31.18"N         112°49'36.10"W           Highway 33         43°36'45.40"N         113° 9'19.18"W           Telegraph Ridge         43°37'26.11"N         112°55'26.47"W           Lincoln Blvd         43°37'26.11"N         112°55'16.89"W           4 Corners         43°37'56.7"N         112°59'18.58"W           4 Corners         43°45'40.09"N         112°43'47.33"W           Gate 4 Parking         43°45'56.23"N </td <td>CFA 1609</td> <td>43°31'52.68"N</td> <td>112°56'41.89"W</td>	CFA 1609	43°31'52.68"N	112°56'41.89"W
Crater Butte       43°35'41.66"N       113°8'58.28"W         UAV Runway       43°35'55.19"N       112°54'20.74"W         Howe Peak Parking Area       43°41'52.15"N       113°3'5.20"W         Rattlesnake Ridge       43°48'4.28"N       112°51'1.99"W         HFTB       43°31'17.73"N       112°53'50.98"W         WRRTF       43°49'51.62"N       112°41'28.70"W         T3 East       43°36'12.17"N       112°53'18.18"W         T3 West       43°37'28.09"N       112°57'35.50"W         T17       43°39'9.51"N       112°50'13.17"W         T20       43°41'49.42"N       112°49'10.61"W         Gate 1 Shelters       43°30'39.81"N       112°53'45.57"W         Filmore Roadway       43°31'31.18"N       112°49'36.10"W         Highway 33       43°36'45.40"N       113° 9'19.18"W         Telegraph Ridge       43°32'24.17"N       112°55'26.47"W         Ramp at Railroad       43°37'26.11"N       112°55'26.47"W         Lincoln Blvd       43°40'0.25"N       112°52'16.89"W         4 Corners       43°59'15.03"N       112°43'47.33"W         Gate 4 Parking       43°46'54.09"N       112°45'27.51"W         Antelope       43°43'20.75"N       112°45'27.51"W         Reno       44°3'43'6.66	PBF -613	43°32'27.45"N	112°51'43.91"W
UAV Runway       43°35'55.19"N       112°54'20.74"W         Howe Peak Parking Area       43°41'52.15"N       113° 3'5.20"W         Rattlesnake Ridge       43°48'4.28"N       112°51'1.99"W         HFTB       43°31'17.73"N       112°53'50.98"W         WRRTF       43°49'51.62"N       112°41'28.70"W         T3 East       43°36'12.17"N       112°53'18.18"W         T3 West       43°37'28.09"N       112°57'35.50"W         T17       43°39'9.51"N       112°50'13.17"W         T20       43°41'49.42"N       112°49'10.61"W         Gate 1 Shelters       43°30'39.81"N       112°53'45.57"W         Filmore Roadway       43°31'31.18"N       112°49'36.10"W         Highway 33       43°36'45.40"N       113° 9'19.18"W         Telegraph Ridge       43°37'26.11"N       112°55'26.47"W         Ramp at Railroad       43°37'26.11"N       112°55'26.47"W         Lincoln Blvd       43°40'0.25"N       112°59'18.58"W         4 Corners       43°59'15.03"N       112°43'47.33"W         Gate 4 Parking       43°46'54.09"N       112°43'47.33"W         Antelope       43°43'20.75"N       112°43'55.42"W         Reno       44°3'46.66"N       112°45'27.51"W         Site 8       43°35'56.23"N <td>PBF -612</td> <td>43°33'17.30"N</td> <td>112°52'1.06"W</td>	PBF -612	43°33'17.30"N	112°52'1.06"W
Howe Peak Parking Area       43°41'52.15"N       113°3'5.20"W         Rattlesnake Ridge       43°48'4.28"N       112°51'1.99"W         HFTB       43°31'17.73"N       112°53'50.98"W         WRRTF       43°49'51.62"N       112°41'28.70"W         T3 East       43°36'12.17"N       112°53'18.18"W         T3 West       43°37'28.09"N       112°57'35.50"W         T17       43°39'9.51"N       112°50'13.17"W         T20       43°41'49.42"N       112°49'10.61"W         Gate 1 Shelters       43°30'39.81"N       112°53'45.57"W         Filmore Roadway       43°31'31.18"N       112°49'36.10"W         Highway 33       43°36'45.40"N       113° 9'19.18"W         Telegraph Ridge       43°32'24.17"N       112°35'27.34"W         Ramp at Railroad       43°37'26.11"N       112°55'26.47"W         Lincoln Blvd       43°34'0'0.25"N       112°55'16.89"W         8 Mile       44°3'57.67"N       112°59'18.58"W         4 Corners       43°59'15.03"N       112°43'47.33"W         Gate 4 Parking       43°46'54.09"N       112°45'27.51"W         Antelope       43°43'20.75"N       112°45'27.51"W         Reno       44°3'46.66"N       112°45'27.51"W         Site 8       43°35'56.23"N	Crater Butte	43°35'41.66"N	113° 8'58.28"W
Area       43°41'52.15"N       113° 3'5.20"W         Rattlesnake Ridge       43°48'4.28"N       112°51'1.99"W         HFTB       43°31'17.73"N       112°53'50.98"W         WRRTF       43°49'51.62"N       112°41'28.70"W         T3 East       43°36'12.17"N       112°53'18.18"W         T3 West       43°37'28.09"N       112°57'35.50"W         T17       43°39'9.51"N       112°50'13.17"W         T20       43°41'49.42"N       112°49'10.61"W         Gate 1 Shelters       43°30'39.81"N       112°53'45.57"W         Filmore Roadway       43°31'31.18"N       112°49'36.10"W         Highway 33       43°36'45.40"N       113° 9'19.18"W         Telegraph Ridge       43°32'24.17"N       112°55'26.47"W         Ramp at Railroad       43°37'26.11"N       112°55'26.47"W         Lincoln Blvd       43°40'0.25"N       112°55'16.89"W         4 Corners       43°57.67"N       112°59'18.58"W         4 Corners       43°59'15.03"N       112°43'47.33"W         Gate 4 Parking       43°46'54.09"N       112°45'27.51"W         Antelope       43°46'54.09"N       112°45'27.51"W         Reno       44°3'46.66"N       112°43'55.42"W         Res       43°35'56.23"N       112°55'17.69"	UAV Runway	43°35'55.19"N	112°54'20.74"W
Rattlesnake Ridge       43°48'4.28"N       112°51'1.99"W         HFTB       43°31'17.73"N       112°53'50.98"W         WRRTF       43°49'51.62"N       112°41'28.70"W         T3 East       43°36'12.17"N       112°53'18.18"W         T3 West       43°37'28.09"N       112°57'35.50"W         T17       43°39'9.51"N       112°50'13.17"W         T20       43°41'49.42"N       112°49'10.61"W         Gate 1 Shelters       43°30'39.81"N       112°53'45.57"W         Filmore Roadway       43°31'31.18"N       112°49'36.10"W         Highway 33       43°36'45.40"N       113° 9'19.18"W         Telegraph Ridge       43°32'24.17"N       112°55'26.47"W         Ramp at Railroad       43°37'26.11"N       112°55'26.47"W         Lincoln Blvd       43°40'0.25"N       112°55'16.89"W         8 Mile       44°3'57.67"N       112°55'18.58"W         4 Corners       43°59'15.03"N       112°43'47.33"W         Gate 4 Parking       43°46'54.09"N       112°45'27.51"W         Antelope       43°43'20.75"N       112°43'55.42"W         Reno       44°3'46.66"N       112°43'55.42"W         Res       43°35'56.23"N       112°55'17.69"W         C 1       43°43'34.69"N       112°51'46'35.1	-		
HFTB 43°31'17.73"N 112°53'50.98"W WRRTF 43°49'51.62"N 112°41'28.70"W T3 East 43°36'12.17"N 112°53'18.18"W T3 West 43°37'28.09"N 112°57'35.50"W T17 43°39'9.51"N 112°50'13.17"W T20 43°41'49.42"N 112°49'10.61"W Gate 1 Shelters 43°30'39.81"N 112°53'45.57"W Filmore Roadway 43°31'31.18"N 112°49'36.10"W Highway 33 43°36'45.40"N 113° 9'19.18"W Telegraph Ridge 43°32'24.17"N 112°35'27.34"W Ramp at Railroad 43°37'26.11"N 112°55'26.47"W Lincoln Blvd 43°40'0.25"N 112°55'16.89"W 8 Mile 44° 3'57.67"N 112°59'18.58"W 4 Corners 43°59'15.03"N 112°43'47.33"W Gate 4 Parking 43°46'54.09"N 112°45'27.51"W Antelope 43°43'20.75"N 112°45'27.51"W Reno 44° 3'46.66"N 112°43'55.42"W RR South 43°35'0.97"N 112°55'17.69"W C 1 43°43'34.69"N 112°55'17.69"W C 2 43°36'25.04"N 112°55'17.69"W C 2 43°36'25.04"N 112°51'57.60"W West Gravel (Alternate) 43°40'36.00"N 112°51'57.60"W West Gravel (Alternate) 43°40'36.00"N 112°51'44.40"W Site 4 43°41'30.19"N 112°51'4.40"W Site 1 43°41'30.19"N 112°54'14.40"W	Area		
WRRTF       43°49'51.62"N       112°41'28.70"W         T3 East       43°36'12.17"N       112°53'18.18"W         T3 West       43°37'28.09"N       112°57'35.50"W         T17       43°39'9.51"N       112°50'13.17"W         T20       43°41'49.42"N       112°49'10.61"W         Gate 1 Shelters       43°30'39.81"N       112°53'45.57"W         Filmore Roadway       43°31'31.18"N       112°49'36.10"W         Highway 33       43°36'45.40"N       113° 9'19.18"W         Telegraph Ridge       43°32'24.17"N       112°35'27.34"W         Ramp at Railroad       43°37'26.11"N       112°55'26.47"W         Lincoln Blvd       43°40'0.25"N       112°55'16.89"W         8 Mile       44°3'57.67"N       112°59'18.58"W         4 Corners       43°59'15.03"N       112°43'47.33"W         Gate 4 Parking       43°46'54.09"N       112°45'27.51"W         Antelope       43°43'20.75"N       112°43'55.42"W         RR South       43°35'56.23"N       112°55'17.69"W         C 1       43°43'34.69"N       112°55'17.69"W         C 2       43°36'25.04"N       112°51'57.60"W         West Gravel       (Alternate)       43°40'36.00"N       112°51'57.60"W         West Gravel       (Alterna	Rattlesnake Ridge	43°48'4.28"N	112°51'1.99"W
T3 East       43°36'12.17"N       112°53'18.18"W         T3 West       43°37'28.09"N       112°57'35.50"W         T17       43°39'9.51"N       112°50'13.17"W         T20       43°41'49.42"N       112°49'10.61"W         Gate 1 Shelters       43°30'39.81"N       112°53'45.57"W         Filmore Roadway       43°31'31.18"N       112°49'36.10"W         Highway 33       43°36'45.40"N       113° 9'19.18"W         Telegraph Ridge       43°32'24.17"N       112°35'27.34"W         Ramp at Railroad       43°37'26.11"N       112°55'26.47"W         Lincoln Blvd       43°40'0.25"N       112°52'16.89"W         8 Mile       44°3'57.67"N       112°59'18.58"W         4 Corners       43°59'15.03"N       112°43'47.33"W         Gate 4 Parking       43°46'54.09"N       112°43'47.33"W         Antelope       43°43'20.75"N       112°43'55.42"W         Reno       44°3'46.66"N       112°43'55.42"W         Resouth       43°35'0.97"N       112°55'17.69"W         C 1       43°43'34.69"N       112°55'17.69"W         C 2       43°36'25.04"N       112°51'48.14"W         Site 5       43°39'35.95"N       112°51'57.60"W         West Gravel       (Alternate)       43°42'43.96"N <td>HFTB</td> <td>43°31'17.73"N</td> <td>112°53'50.98"W</td>	HFTB	43°31'17.73"N	112°53'50.98"W
T3 West       43°37'28.09"N       112°57'35.50"W         T17       43°39'9.51"N       112°50'13.17"W         T20       43°41'49.42"N       112°49'10.61"W         Gate 1 Shelters       43°30'39.81"N       112°53'45.57"W         Filmore Roadway       43°31'31.18"N       112°49'36.10"W         Highway 33       43°36'45.40"N       113° 9'19.18"W         Telegraph Ridge       43°32'24.17"N       112°35'27.34"W         Ramp at Railroad       43°37'26.11"N       112°55'26.47"W         Lincoln Blvd       43°40'0.25"N       112°52'16.89"W         8 Mile       44°3'57.67"N       112°59'18.58"W         4 Corners       43°59'15.03"N       112°43'47.33"W         Gate 4 Parking       43°46'54.09"N       112°43'47.33"W         Antelope       43°43'20.75"N       113°32'26.51"W         Reno       44°3'46.66"N       112°43'55.42"W         RR South       43°35'0.97"N       112°55'17.69"W         C 1       43°43'34.69"N       112°55'17.69"W         C 2       43°36'25.04"N       112°54'18.14"W         Site 5       43°39'35.95"N       112°51'45.00"W         West Gravel       (Alternate)       43°42'43.96"N       112°51'4.40"W         Site 4       43°42'43.96"N	WRRTF	43°49'51.62"N	112°41'28.70"W
T17       43°39'9.51"N       112°50'13.17"W         T20       43°41'49.42"N       112°49'10.61"W         Gate 1 Shelters       43°30'39.81"N       112°53'45.57"W         Filmore Roadway       43°31'31.18"N       112°49'36.10"W         Highway 33       43°36'45.40"N       113° 9'19.18"W         Telegraph Ridge       43°32'24.17"N       112°35'27.34"W         Ramp at Railroad       43°37'26.11"N       112°55'26.47"W         Lincoln Blvd       43°40'0.25"N       112°52'16.89"W         8 Mile       44°3'57.67"N       112°59'18.58"W         4 Corners       43°59'15.03"N       112°43'47.33"W         Gate 4 Parking       43°46'54.09"N       112°45'27.51"W         Antelope       43°43'20.75"N       113°32'26.51"W         Reno       44°3'46.66"N       112°43'55.42"W         RR South       43°35'56.23"N       112°55'27.71"W         Site 8       43°35'56.23"N       112°55'17.69"W         C 1       43°43'34.69"N       112°55'4'18.14"W         Site 5       43°39'35.95"N       112°51'57.60"W         West Gravel       43°40'36.00"N       112°51'45.00"W         Site 4       43°42'43.96"N       112°51'4.40"W         Site 1       43°41'30.19"N       112°48'1.27	T3 East	43°36'12.17"N	112°53'18.18"W
T20       43°41'49.42"N       112°49'10.61"W         Gate 1 Shelters       43°30'39.81"N       112°53'45.57"W         Filmore Roadway       43°31'31.18"N       112°49'36.10"W         Highway 33       43°36'45.40"N       113° 9'19.18"W         Telegraph Ridge       43°32'24.17"N       112°35'27.34"W         Ramp at Railroad       43°37'26.11"N       112°55'26.47"W         Lincoln Blvd       43°40'0.25"N       112°52'16.89"W         8 Mile       44° 3'57.67"N       112°59'18.58"W         4 Corners       43°59'15.03"N       112°43'47.33"W         Gate 4 Parking       43°46'54.09"N       112°45'27.51"W         Antelope       43°43'20.75"N       113°32'26.51"W         Reno       44° 3'46.66"N       112°43'55.42"W         RR South       43°35'0.97"N       112°55'17.69"W         C 1       43°43'34.69"N       112°55'17.69"W         C 2       43°36'25.04"N       112°55'157.60"W         West Gravel       43°40'36.00"N       112°52'45.00"W         Site 4       43°40'36.00"N       112°51'4.40"W         Site 1       43°41'30.19"N       112°48'1.27"W	T3 West	43°37'28.09"N	112°57'35.50"W
Gate 1 Shelters       43°30'39.81"N       112°53'45.57"W         Filmore Roadway       43°31'31.18"N       112°49'36.10"W         Highway 33       43°36'45.40"N       113° 9'19.18"W         Telegraph Ridge       43°32'24.17"N       112°35'27.34"W         Ramp at Railroad       43°37'26.11"N       112°55'26.47"W         Lincoln Blvd       43°40'0.25"N       112°52'16.89"W         8 Mile       44° 3'57.67"N       112°59'18.58"W         4 Corners       43°59'15.03"N       112°43'47.33"W         Gate 4 Parking       43°46'54.09"N       112°43'47.33"W         Antelope       43°43'20.75"N       113°32'26.51"W         Reno       44°3'46.66"N       112°43'55.42"W         RR South       43°35'0.97"N       112°55'17.69"W         C 1       43°43'34.69"N       112°55'17.69"W         C 2       43°36'25.04"N       112°54'18.14"W         Site 5       43°39'35.95"N       112°51'57.60"W         West Gravel       (Alternate)       43°40'36.00"N       112°52'45.00"W         Site 4       43°42'43.96"N       112°51'4.40"W         Site 1       43°41'30.19"N       112°48'1.27"W	T17	43°39'9.51"N	112°50'13.17"W
Filmore Roadway       43°31'31.18"N       112°49'36.10"W         Highway 33       43°36'45.40"N       113° 9'19.18"W         Telegraph Ridge       43°32'24.17"N       112°35'27.34"W         Ramp at Railroad       43°37'26.11"N       112°55'26.47"W         Lincoln Blvd       43°40'0.25"N       112°52'16.89"W         8 Mile       44° 3'57.67"N       112°59'18.58"W         4 Corners       43°59'15.03"N       112°43'47.33"W         Gate 4 Parking       43°46'54.09"N       112°45'27.51"W         Antelope       43°43'20.75"N       113°32'26.51"W         Reno       44° 3'46.66"N       112°43'55.42"W         RR South       43°35'0.97"N       112°55'27.71"W         Site 8       43°35'56.23"N       112°55'17.69"W         C 1       43°43'34.69"N       112°46'35.17"W         C 2       43°36'25.04"N       112°54'18.14"W         Site 5       43°39'35.95"N       112°51'57.60"W         West Gravel (Alternate)       43°40'36.00"N       112°52'45.00"W         Site 4       43°42'43.96"N       112°51'4.40"W         Site 1       43°41'30.19"N       112°48'1.27"W	T20	43°41'49.42"N	112°49'10.61"W
Highway 33       43°36'45.40"N       113° 9'19.18"W         Telegraph Ridge       43°32'24.17"N       112°35'27.34"W         Ramp at Railroad       43°37'26.11"N       112°55'26.47"W         Lincoln Blvd       43°40'0.25"N       112°52'16.89"W         8 Mile       44° 3'57.67"N       112°59'18.58"W         4 Corners       43°59'15.03"N       112°43'47.33"W         Gate 4 Parking       43°46'54.09"N       112°45'27.51"W         Antelope       43°43'20.75"N       113°32'26.51"W         Reno       44° 3'46.66"N       112°43'55.42"W         RR South       43°35'0.97"N       112°55'17.69"W         C 1       43°43'34.69"N       112°55'17.69"W         C 2       43°36'25.04"N       112°54'18.14"W         Site 5       43°39'35.95"N       112°51'57.60"W         West Gravel (Alternate)       43°40'36.00"N       112°52'45.00"W         Site 4       43°42'43.96"N       112°51'4.40"W         Site 1       43°41'30.19"N       112°48'1.27"W	Gate 1 Shelters	43°30'39.81"N	112°53'45.57"W
Telegraph Ridge       43°32'24.17"N       112°35'27.34"W         Ramp at Railroad       43°37'26.11"N       112°55'26.47"W         Lincoln Blvd       43°40'0.25"N       112°52'16.89"W         8 Mile       44° 3'57.67"N       112°59'18.58"W         4 Corners       43°59'15.03"N       112°43'47.33"W         Gate 4 Parking       43°46'54.09"N       112°45'27.51"W         Antelope       43°43'20.75"N       113°32'26.51"W         Reno       44° 3'46.66"N       112°43'55.42"W         RR South       43°35'0.97"N       112°55'27.71"W         Site 8       43°35'56.23"N       112°55'17.69"W         C 1       43°43'34.69"N       112°54'18.14"W         Site 5       43°36'25.04"N       112°54'18.14"W         Site 5       43°39'35.95"N       112°51'57.60"W         West Gravel (Alternate)       43°40'36.00"N       112°52'45.00"W         Site 4       43°42'43.96"N       112°51'4.40"W         Site 1       43°41'30.19"N       112°48'1.27"W	Filmore Roadway	43°31'31.18"N	112°49'36.10"W
Ramp at Railroad       43°37'26.11"N       112°55'26.47"W         Lincoln Blvd       43°40'0.25"N       112°52'16.89"W         8 Mile       44°3'57.67"N       112°59'18.58"W         4 Corners       43°59'15.03"N       112°43'47.33"W         Gate 4 Parking       43°46'54.09"N       112°45'27.51"W         Antelope       43°43'20.75"N       113°32'26.51"W         Reno       44°3'46.66"N       112°43'55.42"W         RR South       43°35'0.97"N       112°55'27.71"W         Site 8       43°35'56.23"N       112°55'17.69"W         C 1       43°43'34.69"N       112°46'35.17"W         C 2       43°36'25.04"N       112°54'18.14"W         Site 5       43°39'35.95"N       112°51'57.60"W         West Gravel (Alternate)       43°40'36.00"N       112°52'45.00"W         Site 4       43°42'43.96"N       112°51'4.40"W         Site 1       43°41'30.19"N       112°48'1.27"W	Highway 33	43°36'45.40"N	113° 9'19.18"W
Lincoln Blvd       43°40'0.25"N       112°52'16.89"W         8 Mile       44° 3'57.67"N       112°59'18.58"W         4 Corners       43°59'15.03"N       112°43'47.33"W         Gate 4 Parking       43°46'54.09"N       112°45'27.51"W         Antelope       43°43'20.75"N       113°32'26.51"W         Reno       44° 3'46.66"N       112°43'55.42"W         RR South       43°35'0.97"N       112°55'27.71"W         Site 8       43°35'56.23"N       112°55'17.69"W         C 1       43°43'34.69"N       112°46'35.17"W         C 2       43°36'25.04"N       112°54'18.14"W         Site 5       43°39'35.95"N       112°51'57.60"W         West Gravel (Alternate)       43°40'36.00"N       112°52'45.00"W         Site 4       43°42'43.96"N       112°51'4.40"W         Site 1       43°41'30.19"N       112°48'1.27"W	Telegraph Ridge	43°32'24.17"N	112°35'27.34"W
8 Mile       44° 3'57.67"N       112°59'18.58"W         4 Corners       43°59'15.03"N       112°43'47.33"W         Gate 4 Parking       43°46'54.09"N       112°45'27.51"W         Antelope       43°43'20.75"N       113°32'26.51"W         Reno       44° 3'46.66"N       112°43'55.42"W         RR South       43°35'0.97"N       112°55'27.71"W         Site 8       43°35'56.23"N       112°55'17.69"W         C 1       43°43'34.69"N       112°54'18.14"W         C 2       43°36'25.04"N       112°54'18.14"W         Site 5       43°39'35.95"N       112°51'57.60"W         West Gravel (Alternate)       43°40'36.00"N       112°52'45.00"W         Site 4       43°42'43.96"N       112°51'4.40"W         Site 1       43°41'30.19"N       112°48'1.27"W	Ramp at Railroad	43°37'26.11"N	112°55'26.47"W
4 Corners       43°59'15.03"N       112°43'47.33"W         Gate 4 Parking       43°46'54.09"N       112°45'27.51"W         Antelope       43°43'20.75"N       113°32'26.51"W         Reno       44° 3'46.66"N       112°43'55.42"W         RR South       43°35'0.97"N       112°55'27.71"W         Site 8       43°35'56.23"N       112°55'17.69"W         C 1       43°43'34.69"N       112°46'35.17"W         C 2       43°36'25.04"N       112°54'18.14"W         Site 5       43°39'35.95"N       112°51'57.60"W         West Gravel (Alternate)       43°40'36.00"N       112°52'45.00"W         Site 4       43°42'43.96"N       112°51'4.40"W         Site 1       43°41'30.19"N       112°48'1.27"W	Lincoln Blvd	43°40'0.25"N	112°52'16.89"W
Gate 4 Parking       43°46'54.09"N       112°45'27.51"W         Antelope       43°43'20.75"N       113°32'26.51"W         Reno       44°3'46.66"N       112°43'55.42"W         RR South       43°35'0.97"N       112°55'27.71"W         Site 8       43°35'56.23"N       112°55'17.69"W         C 1       43°43'34.69"N       112°46'35.17"W         C 2       43°36'25.04"N       112°54'18.14"W         Site 5       43°39'35.95"N       112°51'57.60"W         West Gravel (Alternate)       43°40'36.00"N       112°52'45.00"W         Site 4       43°42'43.96"N       112°51'4.40"W         Site 1       43°41'30.19"N       112°48'1.27"W	8 Mile	44° 3'57.67"N	112°59'18.58"W
Antelope 43°43'20.75"N 113°32'26.51"W  Reno 44° 3'46.66"N 112°43'55.42"W  RR South 43°35'0.97"N 112°55'27.71"W  Site 8 43°35'56.23"N 112°55'17.69"W  C 1 43°43'34.69"N 112°46'35.17"W  C 2 43°36'25.04"N 112°54'18.14"W  Site 5 43°39'35.95"N 112°51'57.60"W  West Gravel (Alternate) 43°40'36.00"N 112°52'45.00"W  Site 4 43°42'43.96"N 112°51'4.40"W  Site 1 43°41'30.19"N 112°48'1.27"W	4 Corners	43°59'15.03"N	112°43'47.33"W
Reno       44° 3'46.66"N       112°43'55.42"W         RR South       43°35'0.97"N       112°55'27.71"W         Site 8       43°35'56.23"N       112°55'17.69"W         C 1       43°43'34.69"N       112°46'35.17"W         C 2       43°36'25.04"N       112°54'18.14"W         Site 5       43°39'35.95"N       112°51'57.60"W         West Gravel (Alternate)       43°40'36.00"N       112°52'45.00"W         Site 4       43°42'43.96"N       112°51'4.40"W         Site 1       43°41'30.19"N       112°48'1.27"W	Gate 4 Parking	43°46'54.09"N	112°45'27.51"W
RR South 43°35'0.97"N 112°55'27.71"W  Site 8 43°35'56.23"N 112°55'17.69"W  C 1 43°43'34.69"N 112°46'35.17"W  C 2 43°36'25.04"N 112°54'18.14"W  Site 5 43°39'35.95"N 112°51'57.60"W  West Gravel (Alternate) 43°40'36.00"N 112°52'45.00"W  Site 4 43°42'43.96"N 112°51'4.40"W  Site 1 43°41'30.19"N 112°48'1.27"W	Antelope	43°43'20.75"N	113°32'26.51"W
Site 8       43°35'56.23"N       112°55'17.69"W         C 1       43°43'34.69"N       112°46'35.17"W         C 2       43°36'25.04"N       112°54'18.14"W         Site 5       43°39'35.95"N       112°51'57.60"W         West Gravel (Alternate)       43°40'36.00"N       112°52'45.00"W         Site 4       43°42'43.96"N       112°51'4.40"W         Site 1       43°41'30.19"N       112°48'1.27"W	Reno	44° 3'46.66"N	112°43'55.42"W
C 1	RR South	43°35'0.97"N	112°55'27.71"W
C 2 43°36'25.04"N 112°54'18.14"W  Site 5 43°39'35.95"N 112°51'57.60"W  West Gravel (Alternate) 43°40'36.00"N 112°52'45.00"W  Site 4 43°42'43.96"N 112°51'4.40"W  Site 1 43°41'30.19"N 112°48'1.27"W	Site 8	43°35'56.23"N	112°55'17.69"W
Site 5       43°39'35.95"N       112°51'57.60"W         West Gravel (Alternate)       43°40'36.00"N       112°52'45.00"W         Site 4       43°42'43.96"N       112°51'4.40"W         Site 1       43°41'30.19"N       112°48'1.27"W	C 1	43°43'34.69"N	112°46'35.17"W
West Gravel       43°40'36.00"N       112°52'45.00"W         Site 4       43°42'43.96"N       112°51'4.40"W         Site 1       43°41'30.19"N       112°48'1.27"W	C 2	43°36'25.04"N	112°54'18.14"W
(Alternate)       43°40'36.00"N       112°52'45.00"W         Site 4       43°42'43.96"N       112°51'4.40"W         Site 1       43°41'30.19"N       112°48'1.27"W	Site 5	43°39'35.95"N	112°51'57.60"W
Site 4       43°42'43.96"N       112°51'4.40"W         Site 1       43°41'30.19"N       112°48'1.27"W	West Gravel		
Site 1 43°41'30.19"N 112°48'1.27"W	(Alternate)	43°40'36.00"N	112°52'45.00"W
	Site 4	43°42'43.96"N	112°51'4.40"W
Site 7 43°45'46.70"N 112°44'48.39"W	Site 1	43°41'30.19"N	112°48'1.27"W
	Site 7	43°45'46.70"N	112°44'48.39"W

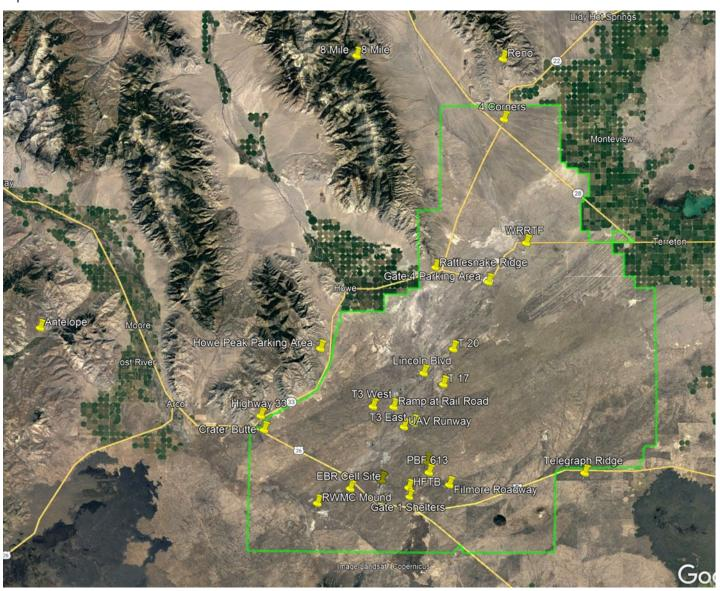
Page 3 of 6

Map 1.

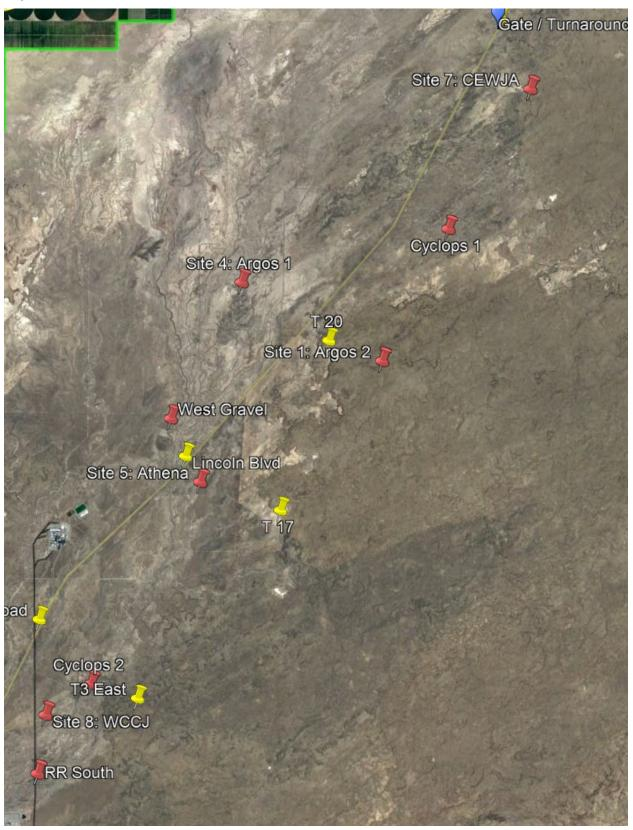


Page 4 of 6

Map 2.



Map 3. Additional Locations



Page 6 of 6

CX Posting No.: DOE-ID-INL-22-022

### SECTION C. Environmental Aspects or Potential Sources of Impact:

#### Air Emissions

Air emissions from portable electrical generators, in place less than one year, are not regulated.

Discharging to Surface-, Storm-, or Ground Water

N/A

#### **Disturbing Cultural or Biological Resources**

Overflights of UAVs and the helicopter and vehicle traffic have a potential to disturb sage grouse.

Please refer to cultural resource review BEA-22-29 in regard to this project. Please contact Reese Cook (208)526-4029 if you have questions.

#### **Generating and Managing Waste**

Activities will generate industrial waste (e.g., common office trash). All Solid Waste will be managed by WGS.

#### Releasing Contaminants

Although not anticipated, there is a potential for spills when using chemicals or fueling equipment. In the event of a spill, notify facility Environmental Staff. If the facility Environmental Staff cannot be contacted, report the release to the Spill Notification Team (208-241-6400). Clean up the spill and turn over spill cleanup materials to WGS.

#### Using, Reusing, and Conserving Natural Resources

Material will be recycled to the extent possible in an effort to minimize waste sent to the landfill.

SECTION D. Determine Recommended Level of Environmental Review, Identify Reference(s), and State Justification: Identify the applicable categorical exclusion from 10 Code of Federal Regulation (CFR) 1021, Appendix B, give the appropriate justification, and the approval date.

For Categorical Exclusions (CXs), the proposed action must not: (1) threaten a violation of applicable statutory, regulatory, or permit requirements for environmental, safety, and health, or similar requirements of Department of Energy (DOE) or Executive Orders; (2) require siting and construction or major expansion of waste storage, disposal, recovery, or treatment or facilities; (3) disturb hazardous substances, pollutants, contaminants, or Comprehensive Environmental Response, Compensation, and Liability Act (CERCLA)-excluded petroleum and natural gas products that pre-exist in the environment such that there would be uncontrolled or unpermitted releases; (4) have the potential to cause significant impacts on environmentally sensitive resources (see 10 CFR 1021). In addition, no extraordinary circumstances related to the proposal exist that would affect the significance of the action. In addition, the action is not "connected" to other action actions (40 CFR 1508.25(a)(1) and is not related to other actions with individually insignificant but cumulatively significant impacts (40 CFR 1608.27(b)(7)).

### References:

10 CFR 1021, Appendix B to Subpart D, item B3.11 "Outdoor tests and experiments on materials and equipment components."

#### Justification:

The proposed action is consistent with 10 CFR 1021, Appendix B to Subpart D categorical exclusion B3.11, "Outdoor tests and experiments for the development, quality assurance, or reliability of materials and equipment (including, but not limited to, weapon system components) under controlled conditions. Covered actions include, but are not limited to, burn tests (such as tests of electric cable fire resistance or the combustion characteristics of fuels), impact tests (such as pneumatic ejector tests using earthen embankments or concrete slabs designated and routinely used for that purpose), or drop, puncture, water-immersion, or thermal tests. Covered actions would not involve source, special nuclear, or byproduct materials, except encapsulated sources manufactured to applicable standards that contain source, special nuclear, or byproduct materials may be used for nondestructive actions such as detector/ sensor development and testing and first responder field training."

Is the project funded by the American Recovery and Reinvestment Act of 2009 (Recovery Act)

Approved by Jason L. Anderson, DOE-ID NEPA Compliance Officer on: 04/18/2022